

HYDRO-METEOROLOGICAL CONDITIONS AND FLOOD DYNAMICS IN GHANA

Prepared by Dr. Joshua Ntajal, Prof. Dr. Mariele Evers



Outline



- 1. Geography of Ghana
 - Climate
 - Hydrology
- 2. Different types of flooding
- 3. Flood dynamics in Ghana



Geography of Ghana



- Ghana is a country in West Africa situated between latitudes 4°30'N and 11°N and longitudes 3°11'W and 1°14'E
- In June 2023, the population of Ghana was estimated to be approximately 32 million
- The relief Ghana is generally low, with the highest elevation of not above 900 m. Many places along the coast have elevations below 50 m (e.g., Accra, Keta, etc.)
- The highest peak in Ghana is Mount Afadja (885 m) in the Volta Region, near Togo
- The country is a blend of coastal plains, rainforests, savannas, highlands, and river systems. This diverse landscape plays a critical role in agriculture, tourism, economy, and culture
- Ghana is endowed with various natural resources, including gold, bauxite, diamond, cocoa, coffee, timber, crude oil, etc.



Figure 1. Map of Ghana showing the topography and tourist attractions areas Source: https://www.worldatlas.com/maps/ghana





RESOURCES

COMMISSION

23'5 N

South \tlantic

Ocean



Climate of Ghana – Temperature

- tropical climate with a mean annual temperature ranging between 22 °C and 36 °C, which increases from south to north (https://gadm.org/maps/GHA.html)
- is influenced by its proximity to the equator and the movement of Inter-Tropical Convergence Zone (ITCZ)
- Climate change projections: the average annual temperature is reported to have increased over the entire West Africa Sub-region by 1.0 °C since 1960 with an average rate of 0.21 °C per decade (Mcsweeney et al., 2023)



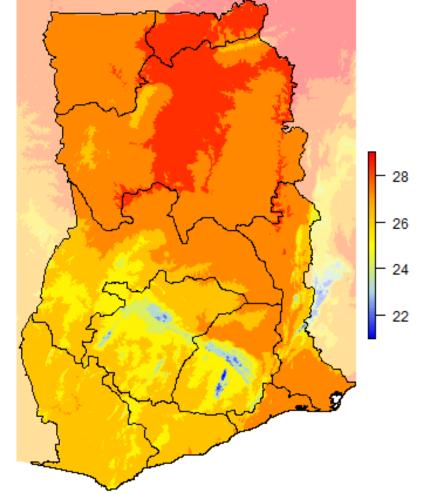


Figure: 2. Map of Ghana showing spatial temperature variation Source: https://gadm.org/maps/GHA.html

and Researc

NATIONAL DISASTER

SOURCES



Climate of Ghana - Rainfall

- Ghana experiences two distinct seasons in a year: wet and dry seasons
- The southern part experiences a tropical wet and dry climate, but the northern part has a tropical savannah climate, characterized by Harmattan (dry and dusty winds) (Awotwi et al., 2021)
- The rainfall decreases spatially from south-western to north and eastwards. In the south-eastern coastal areas, annual total rainfall ranges from 750 mm to 800 mm (Agodzo et al. 2023, Kabo-Bah et al., 2016)
- The south-western part and forest zone of the country records the highest annual rainfall (approx. 2000 mm)
- Rainfall patterns are highly variable with extreme events, contributing to floods and droughts (Awotwi et al., 2021)



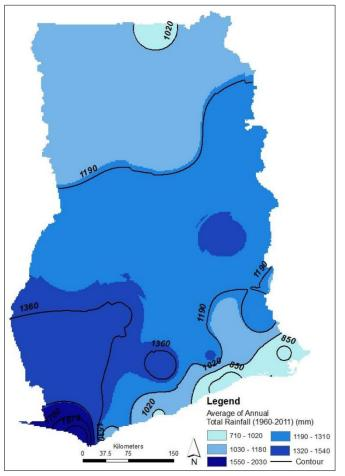


Figure 3. Map of Ghana showing annual total rainfall distribution Source: Kabo-Bah et al. (2016)



ESOURCES









Hydrology of Ghana

- The hydrology of Ghana is defined by its surface water systems (rivers, lakes, etc.), groundwater systems, wetlands, and floodplains
- Ghana is home to several major river systems generally classified as the Volta River system, the South-western, and the coastal river systems
- The Volta River system occupies nearly 68% of the country with freshwater supply (Agodzo et al., 2023)
- The Volta and the Coastal River basins experience the frequent and most devastating floods in Ghana, partly to due low elevation
- Water pollution in river systems is a major challenge in Ghana, due to mineral mining activities

universitätfreiburg



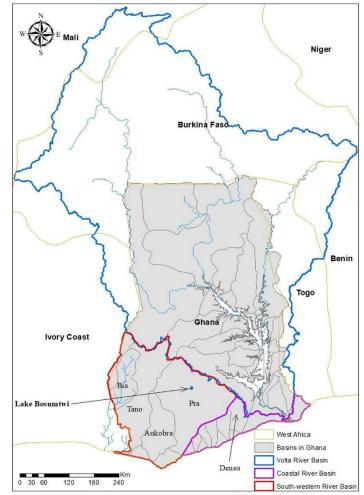


Figure 4. Major River systems in Ghana Source: Agodzo et al. (2023)

Sponsored by the

of Education and Research







Types of floods in Ghana

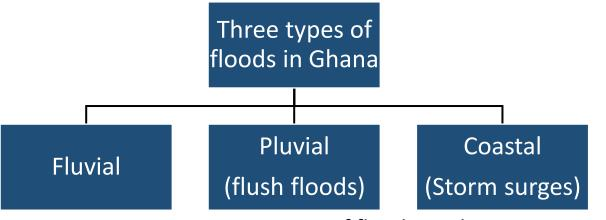


Figure 5. Types of floods in Ghana

- The types of floods are defined based on the causes and origin
- Fluvial (river) floods are common in the river catchment such as the Volta, Odaw, Densu, etc.
- occur when the river overflows its original banks
- Dam spillage also causes fluvial floods in Ghana
- Pluvial or flash floods are common in low-lying areas with poor drainage systems in Accra, Cape Coast, etc.
- This is usually due to extreme high rainfall, blockage of drainage, etc.





Figure 6. Flash floods in Keta, Volta Region, Ghana in July 2023 Source: https://newsghana.com.gh/hundreds-displaced-schoolshomes-flooded-after-heavy-downpour-in-keta/



Flood dynamics in Ghana



- Coastal floods, caused by storm surges are experienced in the south-eastern part of the country. E.g., Keta and the surrounding communities in the Volta Delta (Brempong et al., 2023)
- For example, floods due to storm surges and tidal waves in Keta District displaced over 1,500 people in 2018, and over 4,000 displaced in November 2021 (CitiNews, 2022)



Figure 7. Coastal floods in Keta, Volta Region, Ghana in July 2023 Source: https://citinewsroom.com/2018/04/tidal-waves-displace-residents-of-fuveme-photos/



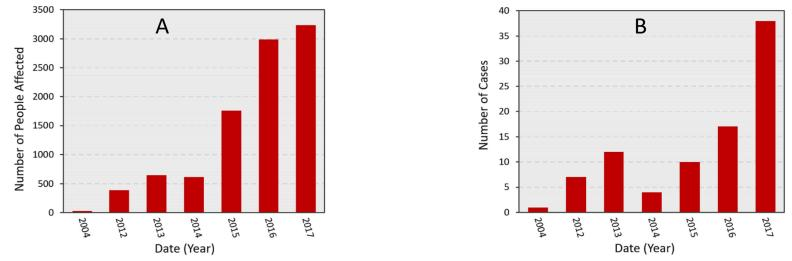
Flood dynamics in Ghana

- Floods have been one of the major disasters in Ghana since 1995 and their frequency has increased over the past decade, due increase in population in vulnerable areas (Ansah et al., 2020)
- Major cities such as Accra, Cape Coast, Kumasi, etc., experience flash and pluvial floods annually (Abass et al., 2023)
- The frequency of fluvial and flash floods in Kumasi has increased over the past years, due to human activities such as building in waterways (Abass et al., 2022)

NATIONAL DISASTER

RESOURCES

COMMISSION



The trend in flood cases and their effects in Kumasi is not different from the cases in Accra, which even records more frequent events

Figure 8 (A and B). Trends in flood cases and the number of people affected in Kumasi from 2004 to 2017 Source: Abass (2022)





Flood dynamics in Ghana



- The Communities in the Odaw River catchment in Accra are major flood hotspots in Accra, which experience floods at least twice a year
- New flood hotspots are emerging in many parts of Ghana, partly due to poor land use planning, and high variability in rainfall patterns – climate change (Agodzo et al. 2023)
- Increasing levels of vulnerability in poor communities will likely increase and further affect their coping capacities (Abass et al., 2022)
- The impacts of floods in Ghana cut across multiple sectors of the economy and the communities.
- Sustainable and innovative solutions are required for mitigation in Ghana



Flood hotspots in Ghana



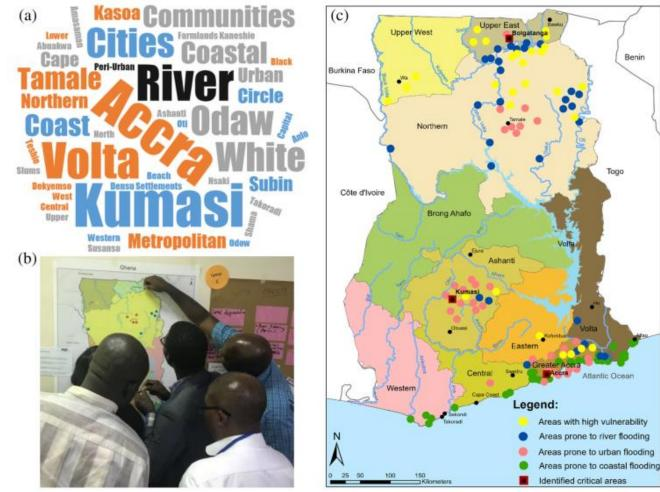


Figure 8. Flood hotspot map of Ghana Source: Almoradie et al. (2020)



References



- Abass, K., Gyasi, R. M., Serbeh, R., Obeng, B., Abass, K., Gyasi, R. M., Serbeh, R., & Obeng, B. (2023). Flood stressors and mental distress among community-dwelling adults in Ghana: a mediation model of flood-risk perceptions Flood stressors and mental distress among community-dwelling adults in Ghana: a mediation model of flood-risk perceptions. *Environmental Hazards, March* 1–18. https://doi.org/10.1080/17477891.2023.2183177
- 2. Abass, K. (2022). Rising incidence of urban floods: understanding the causes for flood risk reduction in Kumasi, Ghana. *GeoJournal*, 87(2), 1367–1384. https://doi.org/10.1007/s10708-020-10319-9
- 3. Agodzo, S. K., Bessah, E., & Nyatuame, M. (2023). A review of the water resources of Ghana in a changing climate and anthropogenic stresses. *Frontiers in Water*, *4*. https://doi.org/10.3389/frwa.2022.973825
- 4. Almoradie, A., M. de Brito, M. Evers, A. Bossa, M. Lumor, C. Norman, Y. Yacouba, J. Hounkpe (2020): Current flood risk management practices in Ghana: Gaps and opportunities for improving resilience. Journal of Flood Risk Management. https://doi.org/10.1111/jfr3.12664.
- Awotwi, A., Annor, T., Anornu, G. K., Quaye-Ballard, J. A., Agyekum, J., Ampadu, B., Nti, I. K., Gyampo, M. A., & Boakye, E. (2021). Climate change impact on streamflow in a tropical basin of Ghana, West Africa. *Journal of Hydrology: Regional Studies, 34*. https://doi.org/10.1016/j.ejrh.2021.100805
- 6. Kabo-Bah, A. T., Diji, C. J., Nokoe, K., Mulugetta, Y., Obeng-Ofori, D., & Akpoti, K. (2016). Multiyear rainfall and temperature trends in the Volta River basin and their potential impact on hydropower generation in Ghana. *Climate*, 4(4). https://doi.org/10.3390/cli4040049
- 7. Mcsweeney, C., New, M., & Lizcano, G. (2023). UNDP Climate Change Country Profiles Ghana General Climate. http://countryprofiles.geog.ox.ac.uk
- Brempong, E. K., Almar, R., Angnuureng, D. B., Mattah, P. A. D., Jayson-Quashigah, P. N., Antwi-Agyakwa, K. T., & Charuka, B. (2023). Coastal Flooding Caused by Extreme Coastal Water Level at the World Heritage Historic Keta City (Ghana, West Africa). *Journal of Marine Science and Engineering*, 11(6). https://doi.org/10.3390/jmse11061144







Sponsored by the



Federal Ministry of Education and Research

Creative Commons 4.0



This material is licensed under the Creative Commons Attribution-ShareAlike 4.0 International License



It is allowed to

Share — copy and redistribute the material in any medium or format for any purpose, even commercially **Adapt** — remix, transform, and build upon the material for any purpose, even commercially

To see a copy of this licence, visit http://creativecommons.org/licenses/by-sa/4.0/